

## Route 77 - Grove

**Route Discussion** 

## Overview

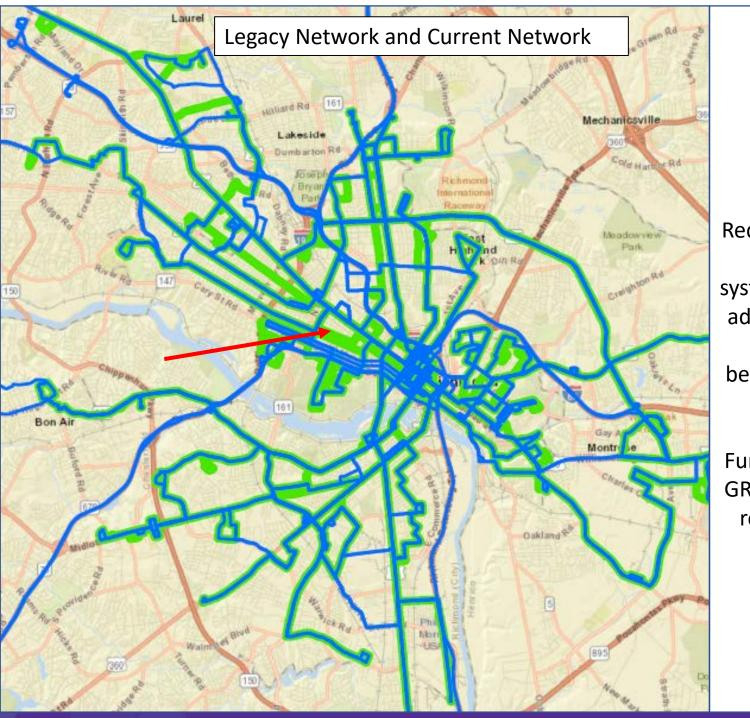
- Background
- Stop Placement Process
- Outreach
- Feedback
- Route Performance
- Next Steps



# Background – Network Redesign

- 2016
  - Construction begins on the Pulse
  - City of Richmond led effort for Network Redesign
  - Outreach
- 2017
  - Outreach
  - Final Plan
- 2018
  - Implementation
  - Transit Development Plan Approved

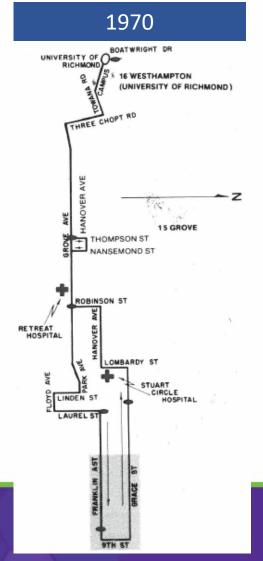


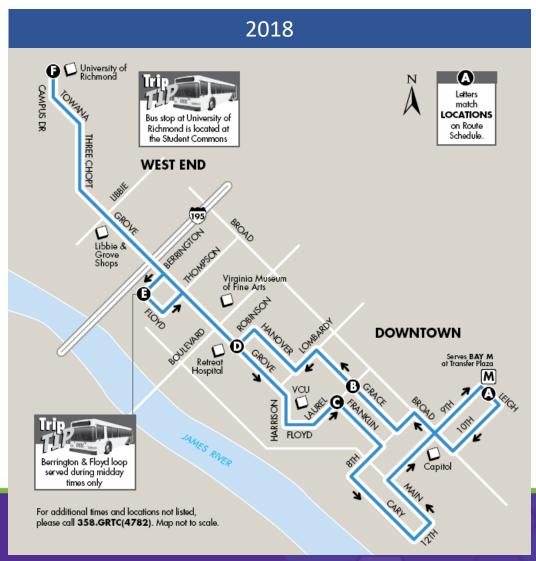


Feedback from
Redesign identified a
gap in the new
system and a need to
add service back on
Grove avenue
between downtown
and U of R.

Funding permittable GRTC prioritized this request for 2020.

# Background









Greater Richmond Transit Company

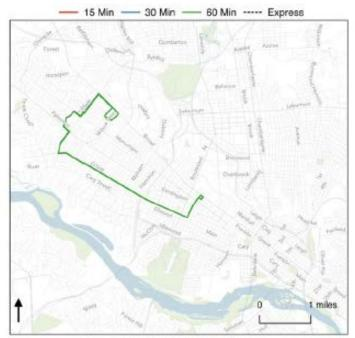
### Service Improvement SI:12 Route 77

Routing: Extend eastern terminus froom Robinson/Broad to

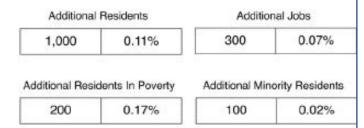
downtown via Grove Ave.

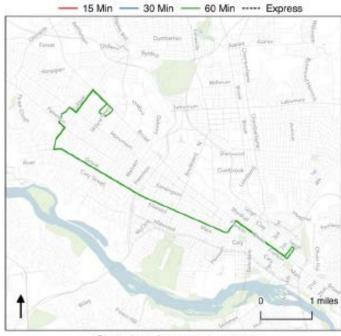
Frequency: No change

Span: No change



**Existing System** 





Service Improvement

- Intended ridership market: lifeline, students
- Extending Route 77 via Grove Avenue, through VCU, along a path similar to the Route 16.
- Provide a one seat ride from Westhampton area to downtown instead of forcing a transfer at Robinson and Broad.
- Part of RTNP to provide additional coverage within the Fan.

Route 77	Annual Miles	Α	nnual Cost
Pre - Sept	152,224	\$	1,237,581
Post - Sept	111,548	\$	906,885
Difference	40,676	\$	330,696



# Stop Placement Process

### Placement Guidelines

Table 2-5 Bus Stop Spacing Guidelines

Service Area Type	Distance Between Stops (feet)	Stops per Mile	
Core (Richmond CBD)	900-1200	5	
Urban	600-1200	4-5	
Suburban	600-2500	Varies <sup>1</sup>	
Rural	600-2500	Varies <sup>1</sup>	

<sup>&</sup>lt;sup>1</sup> In suburban and rural areas, the predominant factor affecting stop spacing and location is the ability to find safe locations for stops along the road and where riders can cross the street. Stop spacing can be closer together and not reduce the average speed of buses in these areas, because the lower density of activity typically means that most stops will not have riders waiting during every trip.

- Accessibility
- Connections to other routes
- Previous Stop Locations



# Stop Placement Process



- Legacy Network Stops (Route 16)
- Current Network Stops (Route 77)
- Proposed Locations for Public Comment



# Stop Placement Process

Conversations with City on Improvements

### Capital Improvement Program

**Transportation** 

#### CITY WIDE TRAFFIC CALMING MEASURES

CATEGORY: TRANSPORTATION

FOCUS AREA: TRANSPORTATION

LOCATION: CD — CITYWIDE PP - ALL

EST. COMPLETION DATE: ONGOING

**DEPARTMENT:** PUBLIC WORKS

**SERVICE:** COMPLETE STREETS / VISION ZERO

**FUND:** 0601

**AWARD(s) #:** 500361 (GO BOND)



**DESCRIPTION & SCOPE:** This project provides for the installation of traffic calming measures (e.g. residential calming circles, pedestrian safety curb extensions, speed cushions, splitters and raised crosswalks). To reduce speeding traffic and improve pedestrian and bicycle safety and connectivity on certain neighborhood streets through the installation of physical traffic calming measures.

**HISTORY & KEY MILESTONES:** Sixteen projects were completed in 2009, thirteen in 2010, forty-seven in 2011, thirty-seven in 2012, seventeen in 2013, sixteen in 2014, nine in 2015, ten in 2016 and nine in 2017. Twelve projects are planned for FY2019.

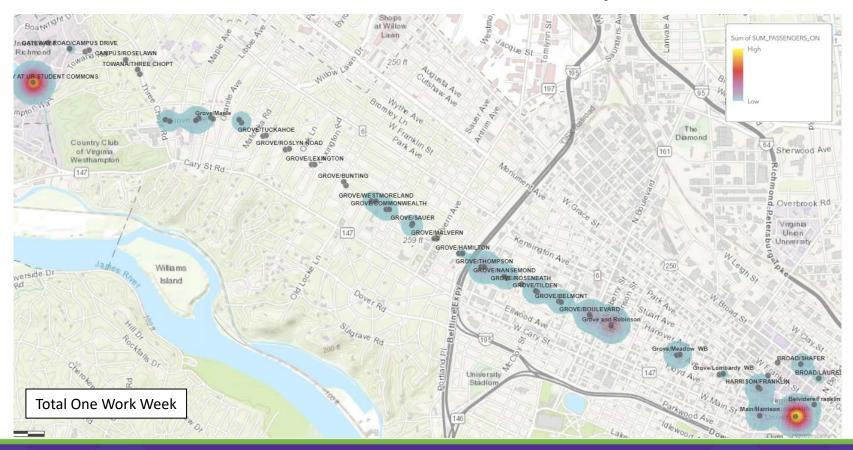


# Outreach

			Comment		
Task	Date	Recipients	Period	Description	Feedback
Public Meeting 1	Feb	U of R			
Public Meeting 2	Feb	St. Mary's			
Public Meeting 3	Feb 13th	Main Library			
City Review Meeting 1	Feb 20th	City of Richmond Staff			
Online Survey	Feb - July	Website - survey monkey	5 months	Included the stop proposals	105 responses, 58 responses for Route 77 (44 support, 14 no), 37 responses for route 77 stop locations (min 15 in support of stops, 0 against, 23 mix of general comment and additional stops requested)
Online Survey	TCD July	vvebsite survey monkey	14 day	8 stops - meadow, stafford,	17 comments: 11 No (5 Strawberry,
Initial Letters	March 3rd	143 Letters, including FDA	comment	lombardy, strawberry	5 Meadow, 1 Lombardy), 6 Support
Original Effective Date	May 10th			COVID Delayed Implementation	
		FDA Included in Distribution			
	July 17th	List			
Public Meeting 4	July 23rd	Virtual			
				Shared the stop final stop	
City Review Meeting 2	July 29th	City of Richmond Staff		recommendations	
			14 day	Feedback add one at Robinson	
2nd Letters	July 30th	13 letters, (hospital block)	comment	eastbound	No comment
Effective Date	September 13th				



# Route Performance - Stops





# Route Performance - Ridership

### Average Ridership by Day

Weekday	Route 50	Route 76	Route 77	Route 79	Total
July 1 - Sept 11	186	54	131	146	517
Sept 11 - Oct 12	284	110	95	162	651

### Average Ridership by Day

Saturday	Route 50	Route 76	Route 77	Route 79	Total
July 1 - Sept 11	126	29	55	n/a	210
Sept 11 - Oct 12	272	44	39	n/a	355

### Average Ridership by Day

Sunday	Route 50	Route 76	Route 77	Route 79	Total
July 1 - Sept 11	107	26	55	n/a	188
Sept 11 - Oct 12	165	31	41	n/a	237



# Next Steps

- Continue to monitor route and stop performance
- Consider alternatives depending on performance:
  - Stop adjustments
  - Frequency changes
  - Curb bump outs

